MINISTRY OF EDUCATION AND HIGHER EDUCATION GRADE 12 EXAMS, 2008

GEOGRAPHY



P/LAND NATIONAL EXAMINATION BOARD





Name
School
Roll Number

Puntland State of Somalia

Ministry of Education

Puntland National Examination Board

Form 4

GEOGRAPHY Examination

June 2008

Time 2 hours

Plus 10 minutes before the exam for reading through the paper

TOTAL TIME 2 hours 10 minutes

INSTRUCTIONS TO CANDIDATES

This paper consists of 18 printed pages.

Count them now. Inform the invigilator if there is any missing.

PART ONE: 10 Multiple Choice Questions

10 marks

PART TWO: 10 structured questions

50 marks

PART THREE: Extended questions

40 marks

- Answer ALL questions in part 1 and 2
- Answer two questions in part 3
- All answers must be written on this paper in the spaces provided immediately after each question.
- Rough work can be done on page 2. This will not be marked
- No extra paper is allowed
- If you make a mistake, cross out the incorrect answer clearly and write your correct answer.




Puntland State of Somalia Secondary School Form Four Examination
Puntland Certificate of Education Geography Examination, June 2008

ose this page for rough work, it will <u>not</u> be marked		



PART ONE 10 [Marks]: Put a <u>circle</u> round the correct answer. There is only one answer for each question.

- 1. The process of rock stratification is directly related to
 - A) the folding of rocks.
 - B) the formation of sedimentary rocks.
 - C) the break down of sedimentary rocks by erosion.
 - D) the forces of tension in the earth's crust.
- 2. Atomic power is derived from a mineral called
 - A) bauxite
 - B) uranium
 - C) graphite
 - D) aluminium
- 3. A dormant volcano is one that
 - A) has not recently erupted
 - B) erupts periodically
 - C) erupts violently
 - D) has not erupted for a very long time
- 4. Which one of the following is not directly related to the water cycle?
 - A}.Evaporation
 - B) River erosion
 - C) Condensation
 - D) Infiltration
- 5. Which one of the following is a characteristic of both polar and mountain climate?
 - A) Ice covering for most of the year.
 - B) Less than 250 mm of rain annually
 - C) Low summer rainfall
 - D) Uniform annual temperature





- 6. Which of the following countries has the highest population density?
 - A) India
 - B) Australia
 - C) Indonesia
 - D) Singapore
- 7. Hinterland can be defined as:
 - A) the area around a port
 - B) the area served by a port
 - C} the port area
 - D) the area connected to a port byroad and rail communications
- 8. What is the main cause of rural-urban migration in Puntland?
 - A) Urban centers have employment and better social amenities than rural areas
 - B) Rural areas have greater population densities than urban areas
 - C) Agriculture cannot be practiced in rural areas
 - D) It is a government policy to improve on urbanization.
- 9. Over fishing means catching:
 - A) more large fish than small fish
 - B) fish larger than standard size
 - C) fish outside the international fishing territories
 - D) more fish than can be replaced by natural means.
- 10. Which of the following environmental hazards is **not** found in Somalia?
 - A) Flash floods and droughts
 - B) Plastic paper menace
 - C) Erosion
 - D) Blizzards and avalanches

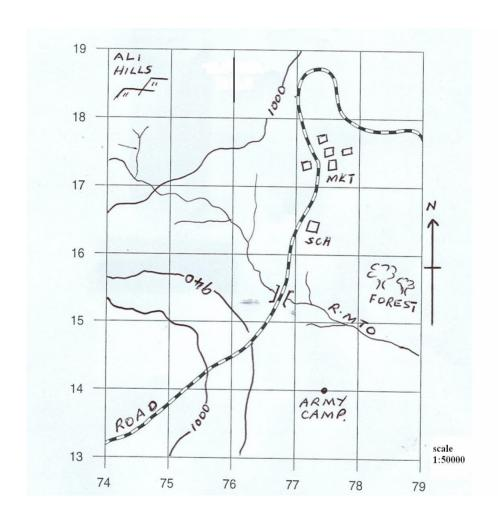


PART TWO: Structured questions (50 MARKS)

Instructions: Answer all **ten** questions in the space provided.

Question 1.

Use the map below to answer the questions which follow.



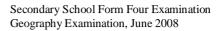
a] Give a six figure grid reference for the position of the Army camp [1mark]

b] State the drainage pattern depicted by river Mto.

[1 mark]

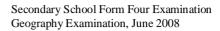
5

©PNEB 2008



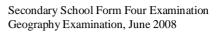


c] State the general direction in which river Mto flows.	[1mark]
d] Taking one grid square to be one square kilometre, calculate the area to North of Northing 16.	the [1 mark]
e] Determine the contour interval of the area covered by the map.	[1 mark]
Question 2	
a] Briefly explain how exfoliation type of physical weathering occurs.	[3 marks]
b] List any two advantages of weathering to man.	[2 marks]





Question 3	
a] What is desertification?	[2 marks]
b] With reference to Puntland, suggest ways by which desertification can controlled.	be [3 marks]
Question 4	
a] What is nomadic pastoralism?	[2 marks]
b] List any three factors that determine the distribution of cattle in Puntlan [3 marks]	d.






Question 5

If you were asked to plan a <i>new town</i> in your area, what factors would you List any five .	u consider? [5 marks]
Question 6	
a] Define the term trade.	[2 marks]
b] List three problems that Puntland faces in an effort to develop external [3marks].	l trade.
Question 7	
<u>waeston /</u>	
a] What is tourism?	[1 mark]

Secondary School Form Four Examination Geography Examination, June 2008

State two tourist attractions in Somalia.		[2 marks]
c] Suggest two ways in which tourism can be in	mproved in Somalia.	[2 marks]
Question 8		
The following is a list for sources of energy.		
Wind, biomass, water, tide, petroleum, solar, g	geothermal, gas, coal, v	vood
Categorize the sources into renewable and nor	n-renewable.	[5 marks]
Renewable sources	Non- Renewable so	ources





Question 9

The table below shows production of crops in an African country for a period of five years. Study the table and answer the questions which follow.

Crop production [in thousands of tonnes]

	1999	2000	2001	2002	2003
Maize	124	167	158	111	82
Sorghum	33	20	45	12	12
Wheat	15	23	37	19	13
Beans	9	14	8	4	4
Peas	3	3	4	3	3

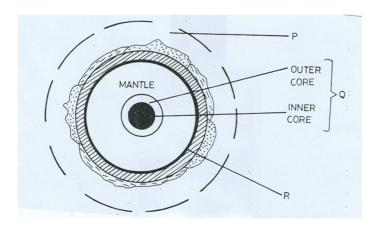
a] What is the difference in output between maize in 2001 and wheat in 19	999? [1 mark]
b] What is the total amount of crop production for the five years?	[1 mark]



c] Calculate the average yearly production of maize.	[1 mark]
d] State any two physical conditions that are necessary for the successfu of wheat .	l growth [2 marks]

Question 10

The diagram below represents the structure of the earth. Use it to answer the questions which follow.




a] Name the parts marked P and Q

[2 marks]

Q

b] State three characteristics of the part marked P

[3 marks]



Question 1



PART THREE: EXTENDED QUESTIONS [40 MARKS]

Instructions: Answer any <u>two</u> questions only. Write your answer in the space provided. Each question is worth 20 marks.

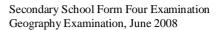
a] Explain any five benefits of forests to man.	[10 marks]



Puntland State of Somalia Secondary School Form Four Examin Puntland Certificate of Education Geography Examination, June 2008

nation	SOM EXAMS

b] Discuss any five characteristics of the equatorial rain forests.	[10 marks]







_	4.	_
Qι	uestion	2

established in Somalia.	e [10 marks]
b] Explain any five problems associated with industrialization.	[10marks]



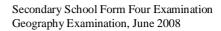
Puntland State of Somalia	Secondary School Form Four Examination
Puntland Certificate of Education	Geography Examination, June 2008
Question 3	
a] Discuss factors that have influence	ed distribution of population in Puntland
•	[10 marks]
	[10 mano]

15 ©PNEB 2008



Secondary School Form Four Examination Geography Examination, June 2008


b] Discuss any five effects of rapid population growth in any other develocountry of your choice.	ping [10marks]





Question 4

a] State and explain five characteristics of plantation agriculture.	[10 marks]





b] Explain any five disadvantages associated with plantation farming.	[10 marks]

END